

14 ACRE RT. 53 WILMINGTON COMMERCIAL

S. Chicago Rd. Wilmington IL 60481

For more information contact:

Mark Goodwin 1-815-741-2226 mgoodwin@bigfarms.com

Goodwin & Associates Real Estate, LLC is an AGENT of the SELLERS.





County: Will
Township: Florence
Gross Land Area: 14 Acres

Property Type: Light Commercial

Possible Uses: Commercial Development

Total Investment: \$375,000.00

Unit Price: \$26,785.71 per acre

Productivity Index (PI): 134

Buildings: There are no buildings on this parcel

Utilities:All utilities are availableZoning:B2 Light Commercial



This prime 14 acre parcel is located along Rt. 53 in Wilmington, IL. In the 2021 zoning plan this parcel is Zoned B2 Light Commercial.

- Zoned B2 Light CommercialSewer Lift Station Located at property
- · Water Main located north of property
- · Great Location

S. Chicago Rd. Wilmington IL 60481



LISTING DETAILS

GENERAL INFORMATION

Listing Name: 14 Acre Rt. 53 Wilmington Commercial

Tax ID Number/APN:09-18-30-100-004Possible Uses:Light CommercialZoning:B2 Light Commercial

AREA & LOCATION

Location Description: This 14 acre Commercial Parcel is located on the east side of Rt. 53

Side of Street: This Commercial Parcel sits on the east side of Rt. 53

Road Type: Blacktop asphalt construction

Property Visibility: Approximately 7000 cars pass by this location daily. **Largest Nearby Street:** Rt. 53 is the largest street near this property.

Largest Nearby Street.

LAND RELATED

Lot Frontage (Feet): This 14 acre parcel has 2360 feet of frontage along Rt. 53.

Lot Depth: The lot is 2360 feet deep from north to south and 370 feet west to east. **Zoning Description:** The parcel is zoned B2 Light Commercial See the brochure for more detail.

Flood Plain or Wetlands: There are no FEMA flood zones or wetlands on this property. Greater detail can be found in the

FEMA Report and the Wetlands map in the brochure.

Topography: The 14 acre Commercial parcel is relatively flat. Greater detail can be found on the topography and

contours maps in the brochure.

Available Utilities: All utilities are available at the site or in close proximity.

LOCATION

Address: Rt. 53

Wilmington, IL 60481

County: Will

14 Acre Rt. 53 Wilmington Commercial S. Chicago Rd. Wilmington IL 60481

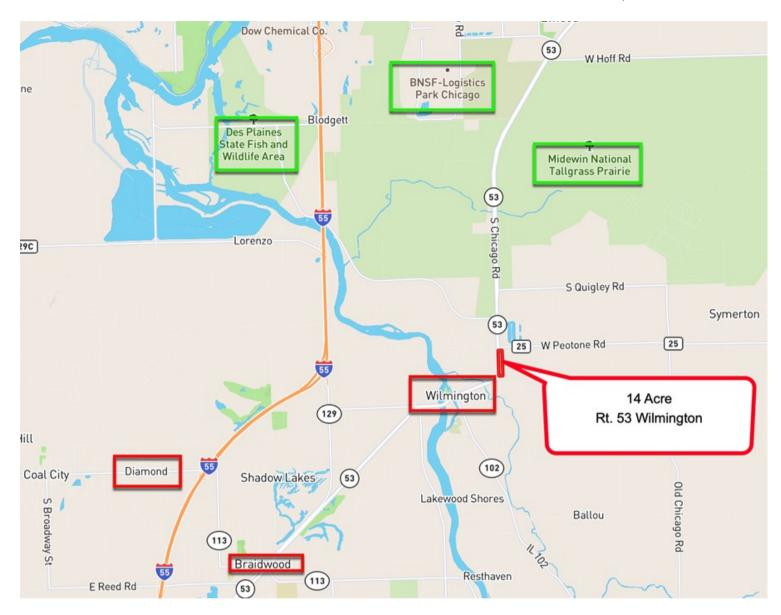


PROPERTY NOTES

The City of Wilmington is located in southwest Will County, Illinois approximately 52 miles southwest of Chicago. The City is situated along the Kankakee River just east of Interstate 55. The redevelopment of the Joliet Arsenal into industrial properties along with access to the surrounding region through Illinois Route 53 and Interstate 55 create great opportunities for growth. The proximity to the Midewin National Tallgrass Prairie, Des Plaines Fish & Wildlife Area, Kankakee River and private outdoor clubs provides for exceptional recreational and outdoor activities.



ROADWAY MAP 14 ACRE RT. 53 WILMINGTON COMMERCIAL FLORENCE TOWNSHIP, WILL COUNTY



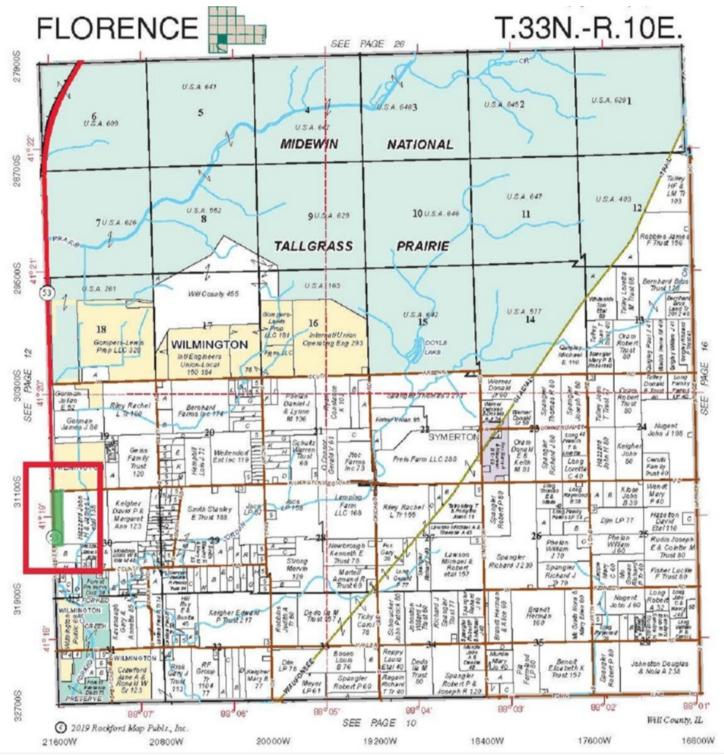


AREA MAP 14 ACRE RT. 53 WILMINGTON COMMERCIAL FLORENCE TOWNSHIP, WILL COUNTY





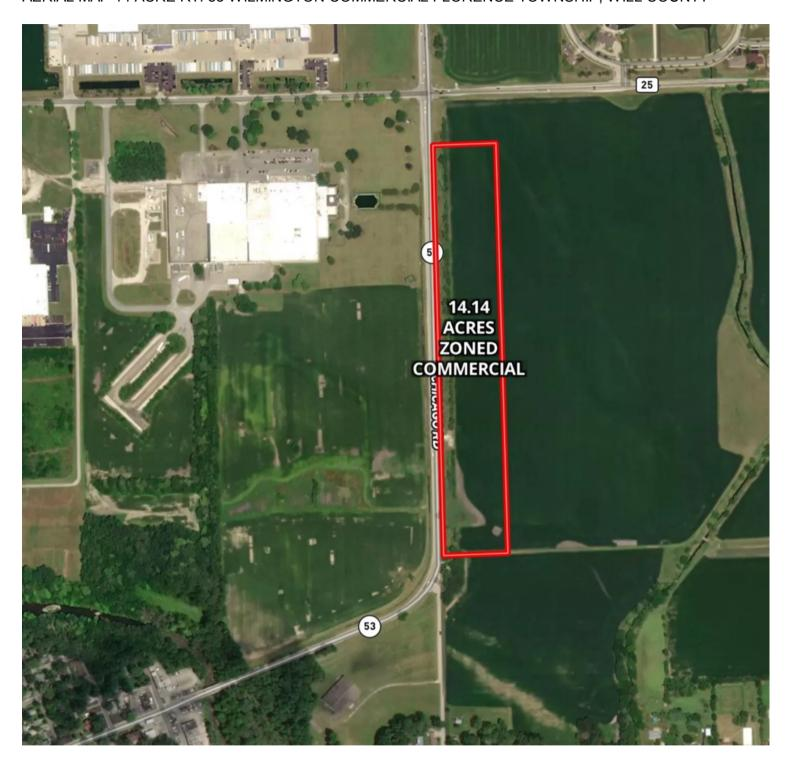
PLAT MAP 14 ACRE RT. 53 WILMINGTON COMMERCIAL FLORENCE TOWNSHIP, WILL COUNTY



Plat Map reprinted with permission of Rockford Map Publishers, Inc.



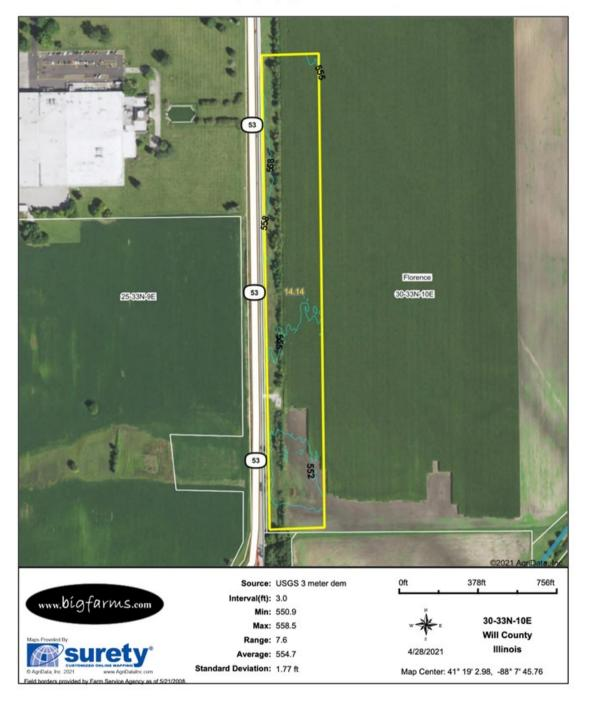
AERIAL MAP 14 ACRE RT. 53 WILMINGTON COMMERCIAL FLORENCE TOWNSHIP, WILL COUNTY





CONTOURS MAP 14 ACRE RT. 53 WILMINGTON COMMERCIAL FLORENCE TOWNSHIP, WILL COUNTY

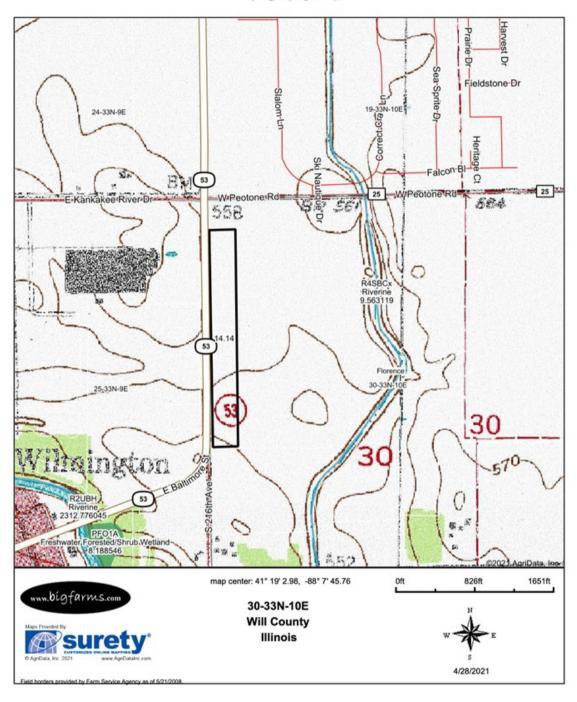
Topography Contours





TOPOGRAPHY MAP 14 ACRE RT. 53 WILMINGTON COMMERCIAL FLORENCE TOWNSHIP, WILL COUNTY

Topography Map





COMPREHENSIVE PLAN INDUSTRIAL14 ACRE RT. 53 WILMINGTON COMMERCIAL FLORENCE TOWNSHIP, WILL COUNTY

SECTION 2: LAND USE

system; a rectilinear street and block pattern designed with sensitivity to the natural landscape; urban design standards that allow for the compatibility of buildings and other neighborhood features as determined by their arrangement, bulk, form, character and landscaping that aid in establishing livable communities; architecture and landscaping, civic buildings, town squares, village greens, and other public facilities that create a sense of place and community identity, enhancing the City's character; and an attractive streetscape that is oriented toward pedestrian activity but encourages the safe and efficient use of the automobile.





Commercial/Recreation

This area represents privately owned and managed open spaces and recreational areas. Permitted uses within this category include those similar in nature to the existing recreational uses within the study area, as well as other innovative active entertainment options or unique venues. These uses will normally require large amounts of land and sufficient buffering from residential areas.

Commercial

The commercial area is designated to provide the services needed for the local and regional residents. The local services can be provided nearby or within residential developments. These commercial uses may be small with little impact to the residential uses. However, to increase the tax base of the community, some commercial uses must be developed which serve the regional customer. These uses are usually larger scale developments which have a larger impact on residents, traffic



and public services. Location of such activities should be designed to be compatible with neighboring residential development. Larger scale commercial developments should occur on

residential development. Larger scale commercial developments should occur on major transportation routes. Local and neighborhood commercial activities should occur on secondary routes or at strategic node locations.

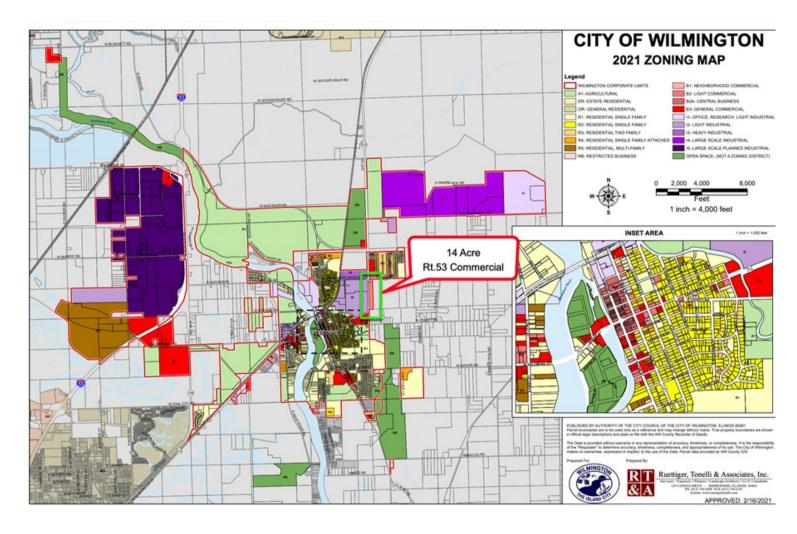


WILMINGTON COMPREHENSIVE PLAN

Page 19



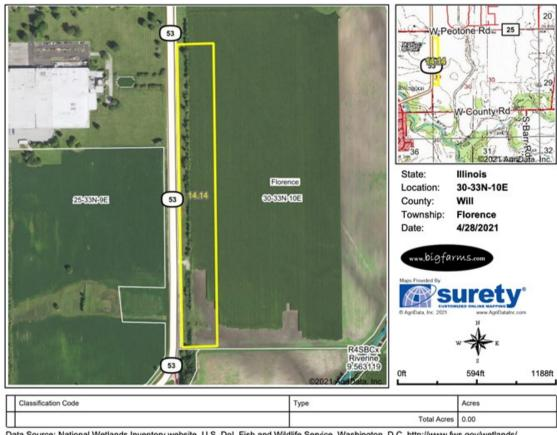
ZONING MAP 14 ACRE RT. 53 WILMINGTON COMMERCIAL FLORENCE TOWNSHIP, WILL COUNTY





WETLAND MAP 14 ACRE RT. 53 WILMINGTON COMMERCIAL FLORENCE TOWNSHIP, WILL COUNTY

Wetlands Map



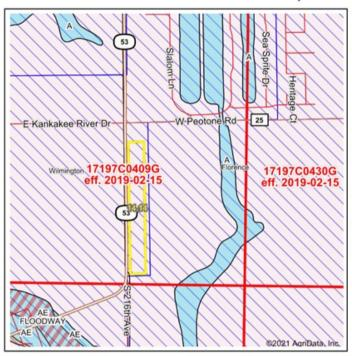
Data Source: National Wetlands Inventory website. U.S. Dol, Fish and Wildlife Service, Washington, D.C. http://www.fws.gov/wetlands/

Field borders provided by Farm Service Agency as of 5/21/2008.



FEMA REPORT 14 ACRE RT. 53 WILMINGTON COMMERCIAL FLORENCE TOWNSHIP, WILL COUNTY

FEMA Report





 State:
 IL
 Acres:
 14.14

 County:
 Will
 Date:
 4/28/2021

 Location:
 30-33N-10E

Township: Florence





Name		Number		County			NFIP Participation		Acres	Percent
CITY OF WILMINGTON 17		170715	170715		Will		Regular		14.14	100%
		•						Total	14.14	100%
Map Change			Date			Case No.		- 2	Acres	Percent
No									0	0%
Zone	SubType				Description			Acres	Percent	
х	AREA OF MINIMAL FLOOD HAZARD			Outside 500-year Floodplain				14.14	100%	
								Total	14.14	100%
Panel				Effective Date					Acres	Percent
17197C0409G				2/15/2019					14.14	100%
								Total	14.14	100%

Flood related information provided by FEMA



MARK GOODWIN PROFESSIONAL BIOGRAPHY

Goodwin & Associates Real Estate, LLC is an experienced Illinois land brokerage firm located in Shorewood, Illinois. We specialize in vacant land sales including farmland and commercial/residential development land. Managing Illinois Land Broker and owner, Mark Goodwin, has extensive background in both agriculture and Real Estate, which provides him the knowledge to effectively negotiate and close transactions.

Since 1996, Mark Goodwin has successfully provided brokerage services to landowners throughout the Midwest earning him the title of Accredited Land Consultant, (ALC) designated by the Realtors Land Institute. Throughout his life experiences Mark has acquired a unique background of understanding both the agricultural side of land sales as well as the development side and has made numerous valuable contacts with land owners, brokers and developers. Mark was awarded Illinois Land Broker of the Year in 2011 by the Illinois RLI Chapter.



AGENCY DISCLOSURE

Goodwin & Associates Real Estate, LLC has previously entered into an agreement with a client to provide certain real estate Illinois brokerage services through a Broker Associate who acts as that client's designated agent. As a result, **Broker Associate will not be acting as your agent but as agent of the seller**.

DISCLAIMER

These materials were prepared by Goodwin & Associates Real Estate, LLC, and contain selected information pertaining to the Property, and do not purport to be all-inclusive or to contain all of the information which prospective investors or users may desire. Additional information and an opportunity to inspect the Property will be made available upon request. Neither the Owner nor Goodwin & Associates Real Estate, LLC, nor any of their respective directors, officers, employees, shareholders or affiliates have made any representation or warranty, express or implied, as to the accuracy or completeness of this Presentation of any of its contents, and no legal commitment or obligation shall arise by reason of the Presentation or its contents. While we obtained the information above from sources we believe to be reliable, we have not verified the occupancy and make no guaranty, warranty or representation about it. It is submitted subject to the possibility of errors, corrections, change of price, or withdrawal without notice. If we have included projections, opinions, assumptions, or estimates they are for the purpose of example only, and may not represent current or future performance of the property. You, your tax, and legal advisers should conduct your own investigations of the property and the transaction.