

Property Overview





Sale Price **\$700,000**

OFFERING SUMMARY

Acreage: 35 Acres

Price / Acre: \$20,000

City: Weeki Wachee

County: Hernando

Property Type: Recreation & Potential Homesite

PROPERTY OVERVIEW

The Weeki Wachee Preserve Rec Tract is $35 \pm$ acres located in Hernando County. The property joins the Weekiwachee Preserve on three sides and features $12 \pm$ Upland Acres [34%] with $23 \pm$ Wetland Acres [66%]. Landcover includes Pine Flatwoods, Freshwater Marshes, Shrub, and Brushland. Access is achieved via Olson Road to a dirt road that leads to the site.


Major commercial activities are near the property along Highway 19 which includes residential development, grocery stores, restaurants, gas stations, car dealerships, entertainment, and healthcare.

The property provides excellent recreational opportunities as it borders the Weekiwachee Preserve. The preserve is over 11,000 acres which gives the sense that the property is much larger than 35 acres. Other conservation areas nearby include the Weeki Wachee Preserve State Park with its world-famous mermaid show and the Chassahowitzka Wildlife Management Area. The Gulf of Mexico is $3 \pm \text{miles}$ west which provides excellent boating and fishing opportunities.

The Weeki Wachee Preserve Rec Tract has a Future Land Use of Conservation [25 \pm acres] and Residential [10 \pm acres], providing excellent opportunities for recreation and a potential homesite. Contact JT today!

Specifications & Features





SPECIFICATIONS & FEATURES

• Hunting & Recreation Properties Land Types:

Land Investment

 $12 \pm \text{Upland Acres} (34\%) / 23 \pm \text{Wetland}$ Uplands / Wetlands:

Acres [66%]

Soil Types: Basinger; Candler; Myakka; Okeelanta

Taxes & Tax Year: \$4.105.94 for 2022

Zoning: Agricultural District / FLU: Conservation & Residential Zoning / FLU:

Weeki Wachee Springs State Park (2 ±

Nearest Point of Interest:

Chassahowitzka Wildlife Management
Area (3 ± Miles)
Gulf of Mexico (3 ± Miles)
Spring Hill (3 ± Miles) Homosassa (20 ± Miles) New Port Richey (20 ± Miles)

Current Use: Recreation

Potential Recreational / Alt Uses: Homesite

Pine Flatwoods: Freshwater Marshes: Land Cover:

Shrub and Brushland

Location





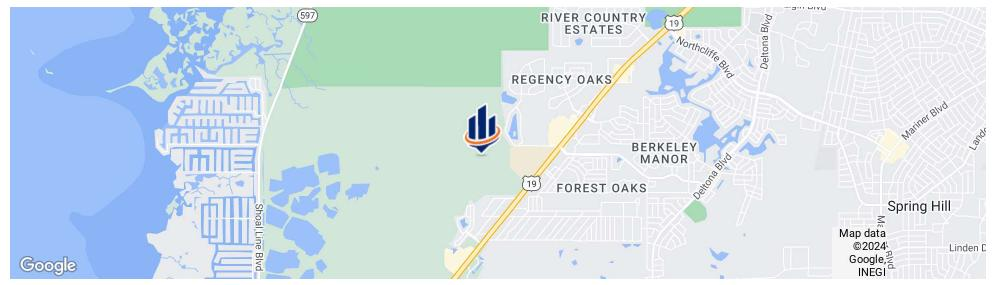
LOCATION & DRIVING DIRECTIONS

Parcel: R1642317000000600000

GPS: 28.4903812, -82.6118972

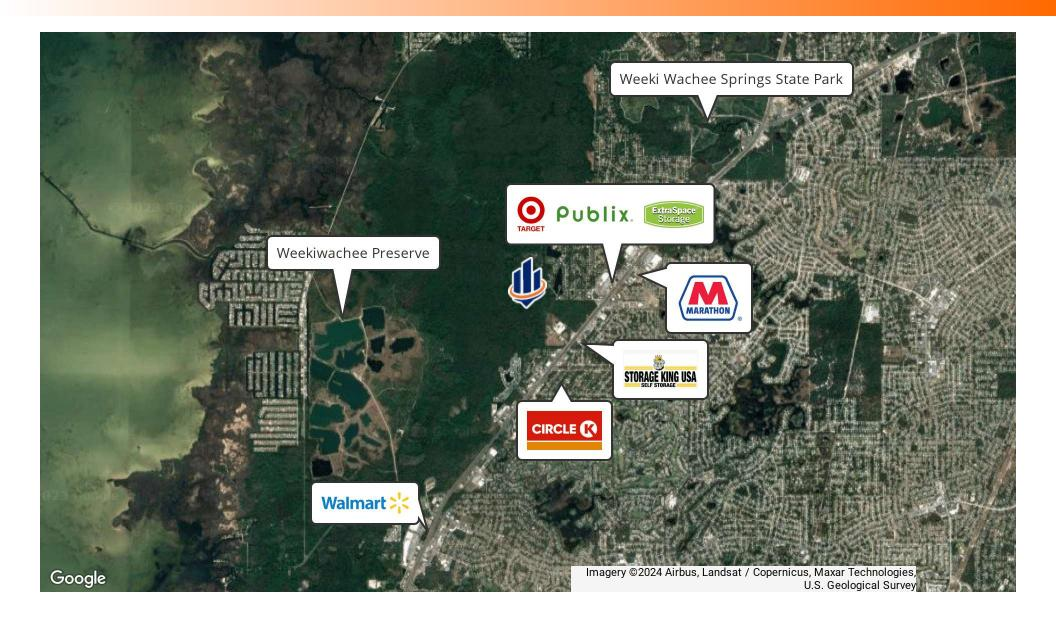
Driving Directions: Contact JT

Showing Instructions: Contact JT



Retailer Map





Photos

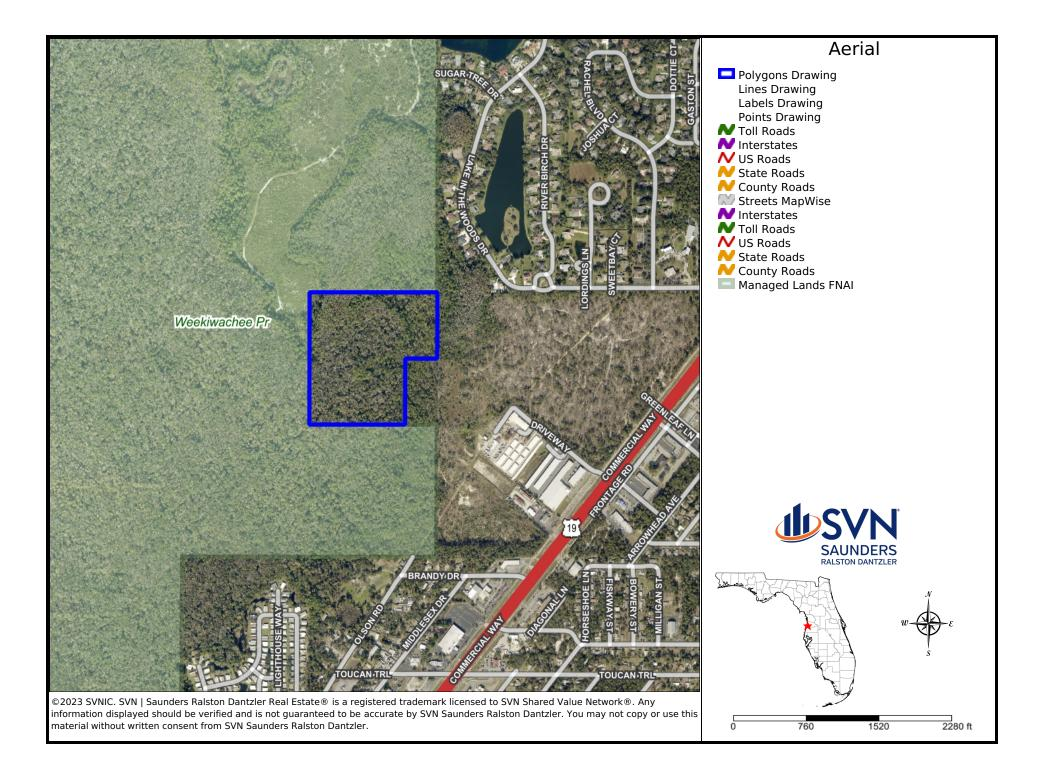


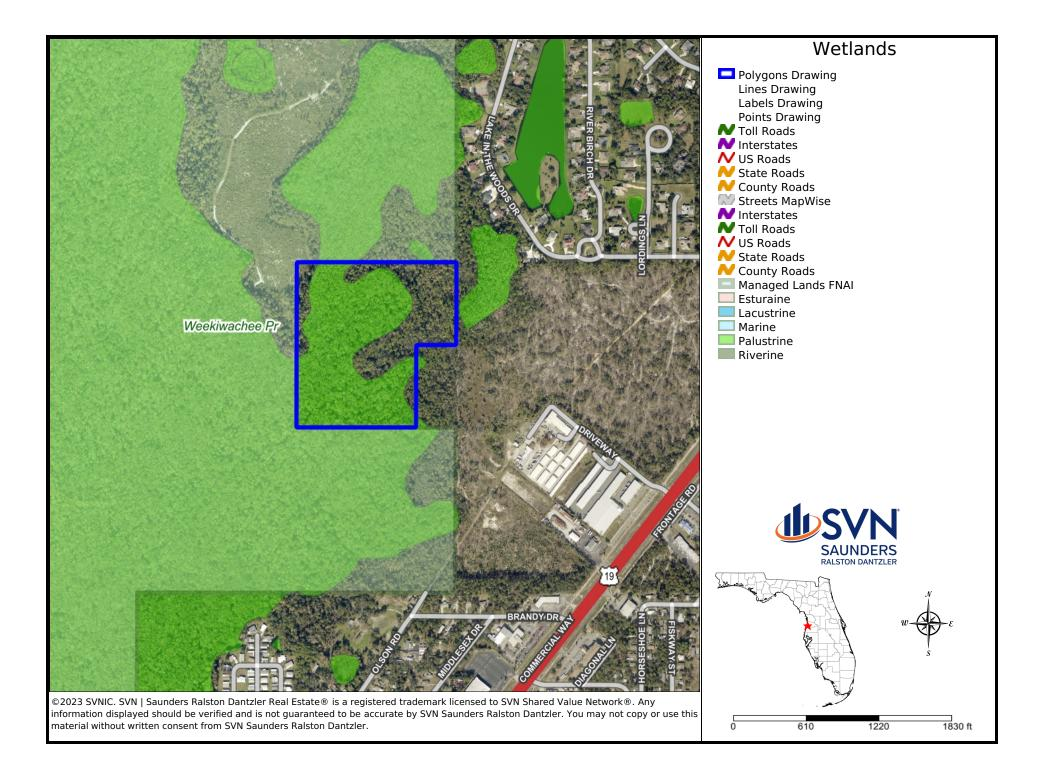


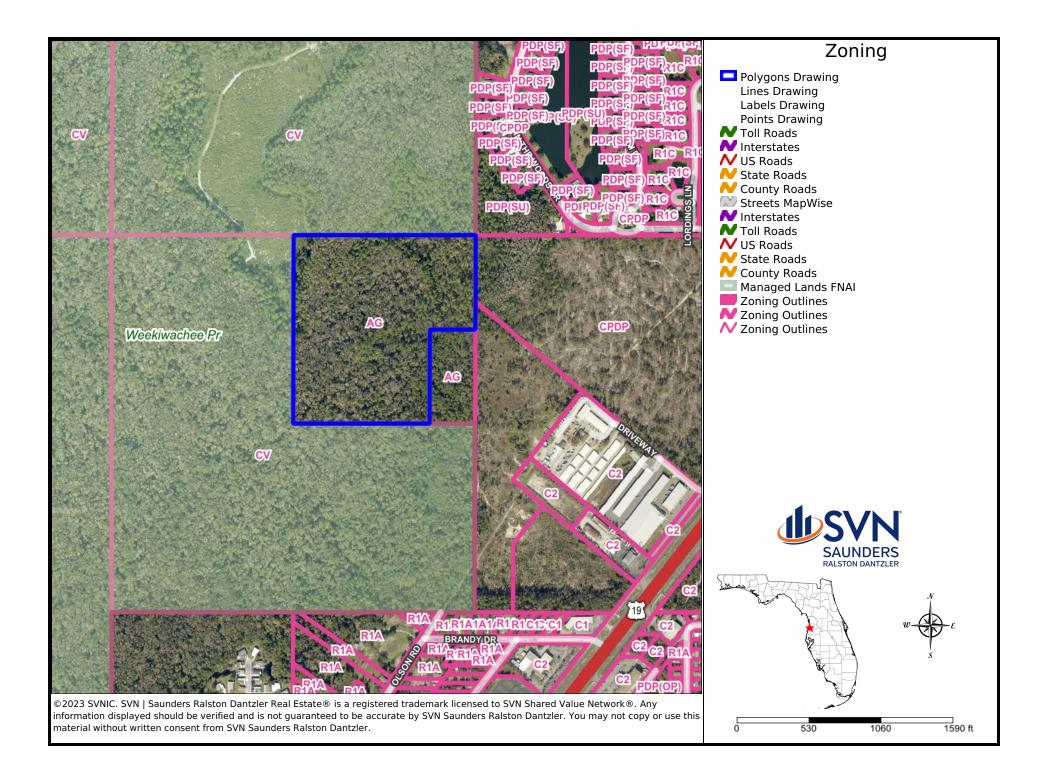


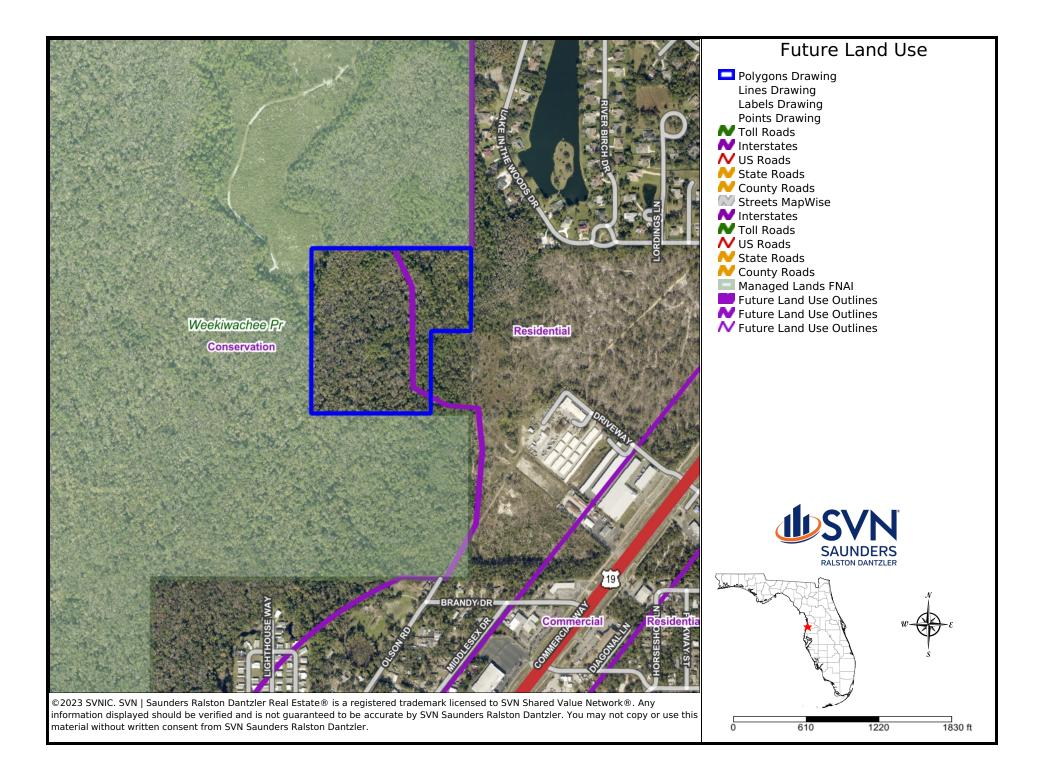


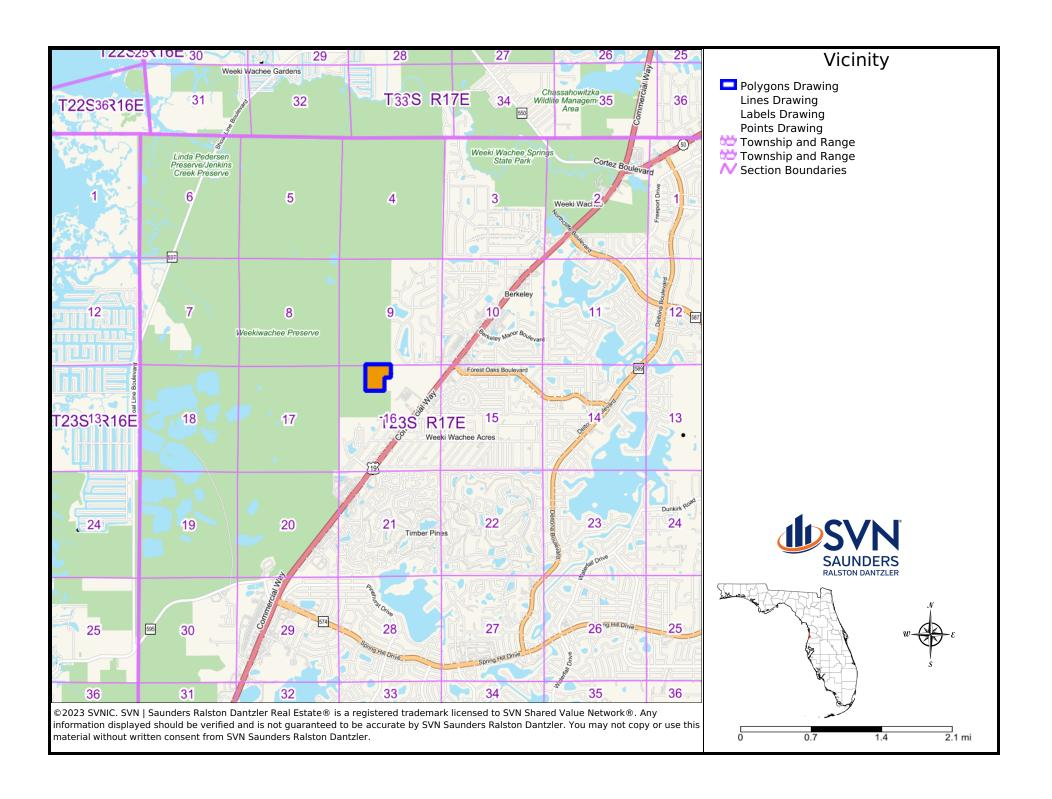














For more information visit www.SVNsaunders.com

HEADOUARTERS

1723 Bartow Rd Lakeland, FL 33801 863,648,1528

ORLANDO

605 E Robinson Street, Suite 410 Orlando, Florida 32801 386.438.5896

NORTH FLORIDA

356 NW Lake City Avenue Lake City, Florida 32055 352.364.0070

GEORGIA

203 E Monroe Street Thomasville, Georgia 31792 229.299.8600

©2024 Saunders Ralston Dantzler Real Estate. All SVN® Offices Independently Owned and Operated SVN | Saunders Ralston Dantzler Real Estate is a full-service land and commercial real estate brokerage representing buyers, sellers, investors, institutions, and landowners since 1996. We are recognized nationally as an authority on all types of land, including agriculture, ranch, recreation, and residential development. Our commercial real estate services include property management, leasing and tenant representation, valuation, business brokerage, and advisory and counseling services for office, retail, industrial, and multifamily properties. Our firm also features an auction company, a forestry division, international partnerships, and extensive expertise in conservation easements. Located in Florida, Georgia, and Alabama, we provide proven leadership and collaborative expertise backed by the strength of the SVN® global platform.

























